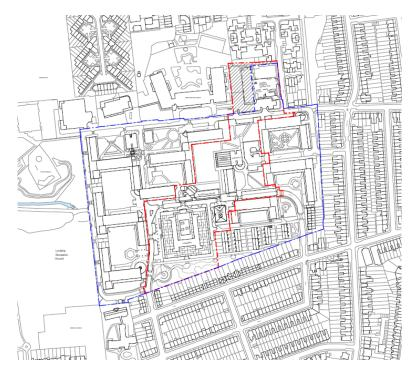
## Appendix 2

## Plans and Images for Planning Application ref. HGY/2022/0823

## Existing Site Location Plan



### Aerial Image of Proposed Development



# Ground Floor Site Plan



# Townhouses Image



## Tangmere and Health Centre Buildings Image



## Northolt Building Image



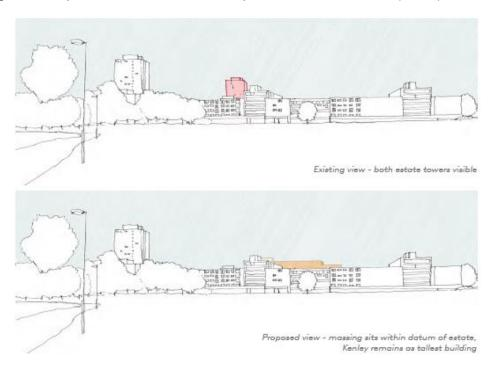
## Moselle Building Image



Tangmere Front Entrance



## Existing and Proposed View from Lordship Recreation Ground (West)



### Existing and Proposed View from Wimborne Road (East)





## Existing and Proposed Views from Gloucester Road (South)





Existing view - existing buildings not visible

Proposed view - gable end of house continues street

### View of Tangmere Building and Terrace Houses from South



# View of Tangmere Building Courtyard



Entrance Controls for Tangmere Building



# View Looking West Along Willan Road



View Southwest from Adams Road, Along New Diagonal Route



# View West Along Adams Road



Image of Proposed New Park



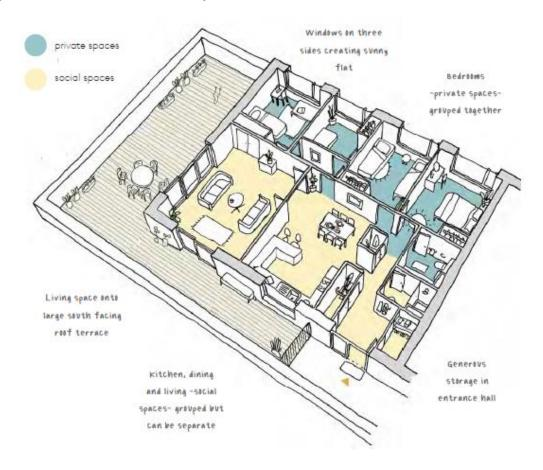
# Anticipated Internal Space Design and Layout



Gallery flat: Internal view from living room to front door and kitchen/dining spaces



### Proposed Four Bedroom Flat Layout



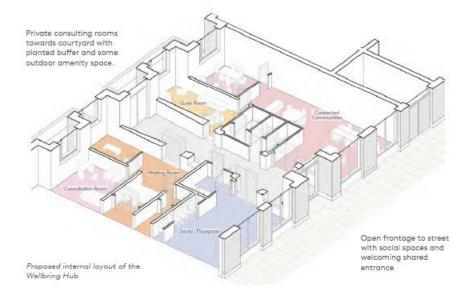
### Communal Entrance Lobby Layout



#### Layout of Non-Residential Uses



### Proposed Wellbeing Hub Layout

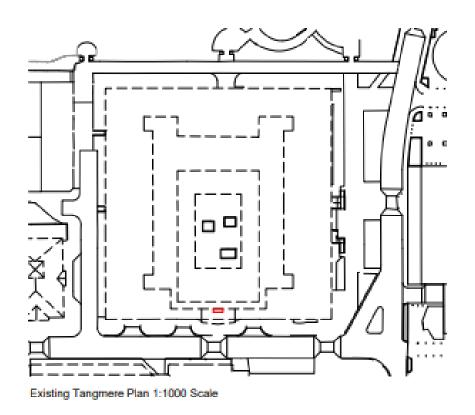


### Car and Cycle Parking Layout

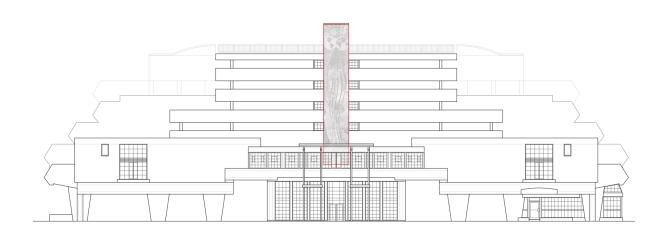


## Plans and Images for Listed Building Consent Application ref. HGY/2022/2816

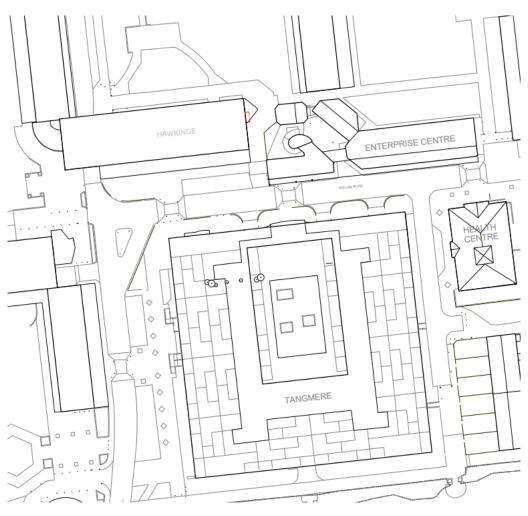
## **Existing Mural Location Plan**



## **Existing Mural Elevation**



## Proposed Mural Location (in red)



# View of proposed Mural Location

